Ref:	139797
Version:	1.1
Date:	June 2015

# **Appendix I**

## **PHOTOGRAPH GALLERY**

Ref:	139797
Version:	1.1
Date:	June 2015

Ref:	139797
Version:	1.1
Date:	June 2015

#### **Site Visit Photo Gallery**

#### Ashley Down



Photograph 1: Concorde Way Cycle Path western side of the railway looking north



Photograph 2: Concorde Way Cycle Path western side of the railway adjacent to proposed station looking south

#### Governance of Railway Investment Projects

Ref:	139797
Version:	1.1
Date:	June 2015



Photograph 3: Proposed station site



Photograph 4: Footpath underbridge at proposed station location (West portal)

Ref:	139797
Version:	1.1
Date:	June 2015



Photograph 5: Northern continuation of cycle way to the west of the railway




Photograph 6: Footpath underbridge at proposed station location (East portal)

Ref:	139797
Version:	1.1
Date:	June 2015

#### Filton Bank



Photograph 7: Filton Bank looking south towards Bristol Temple Meads



Photograph 8: Filton Bank looking north towards Filton Abbey Wood (potential site of Constable Road Station)

Ref:	139797
Version:	1.1
Date:	June 2015



Photograph 9: Pedestrian access to existing footbridge from west side of the railway (Dover Court Road)



Photograph 10: Path to existing footbridge (West side of the railway)

Ref:	139797
Version:	1.1
Date:	June 2015



Photograph 11: Proposed access road location (East side of the railway from Romney Avenue)



Photograph 12: Proposed access road location and adjacent substation

Ref:	139797
Version:	1.1
Date:	June 2015



Photograph 13: Substation adjacent to Filton Bank proposed station (Constable Road Site)





Photograph 14: North Filton (looking East towards A38 overbridge)

Ref:	139797
Version:	1.1
Date:	June 2015



Photograph 15: North Filton (looking West towards Henbury)



Photograph 16: Airbus site entry adjacent to proposed North Filton station

Ref:	139797
Version:	1.1
Date:	June 2015



Photograph 17: Proposed location for car park and vehicle access for North Filton



Photograph 18: Proposed pedestrian access on top of the embankment

Ref:	139797
Version:	1.1
Date:	June 2015

Henbury (East Site)



Photograph 19: Proposed Henbury station location (East site)



Photograph 20: Proposed Henbury station location (East site) (northern side of the railway)

Ref:	139797
Version:	1.1
Date:	June 2015

### Henbury Station (West Site)



Photograph 21: Former Henbury station, looking west towards Hallen Marsh Junction.


Currently occupied by cement company



Photograph 22: Former Henbury station platform looking towards East

Ref:	139797
Version:	1.1
Date:	June 2015

Hallen Marsh



Photograph 23: Hallen Marsh Junction



Photograph 24: Turn outs at Hallen Marsh Junction

Ref:	139797
Version:	1.1
Date:	June 2015

### St. Andrews Crossing




Photograph 25: St. Andrew's level crossing



Photograph 26: St. Andrew's level crossing control cabinet

Ref:	139797
Version:	1.1
Date:	June 2015

Yate



Photograph 27: Yate station Platform 2 looking North towards Gloucester



Photograph 28: Turnouts near Yate station towards Westerleigh Junction

Ref:	139797
Version:	1.1
Date:	June 2015



Photograph 29 Yate Station platform 1 looking south towards Westerleigh junction

Ref:	139797
Version:	1.1
Date:	June 2015

This page left deliberately blank